# SPLATNet: Sparse Lattice Networks for Point Cloud Processing

Hang Su **UMass Amherst**  Varun Jampani **NVIDIA** 

**Deqing Sun NVIDIA** 

**Evangelos Kalogerakis UMass** Amherst

Subhransu Maji **UMass Amherst** 

Ming-Hsuan Yang UC Merced

Jan Kautz **NVIDIA** 

# Abstract

We present a network architecture for processing point clouds that directly operates on a collection of points represented as a sparse set of samples in a high-dimensional lattice. Naïvely applying convolutions on this lattice scales poorly, both in terms of memory and computational cost, as the size of the lattice increases. Instead, our network uses sparse bilateral convolutional layers as building blocks. These layers maintain efficiency by using indexing structures to apply convolutions only on occupied parts of the lattice, and allow flexible specifications of the lattice structure enabling hierarchical and spatially-aware feature learning, as well as joint 2D-3D reasoning. Both point-based and image-based representations can be easily incorporated in a network with such layers and the resulting model can be trained in an end-to-end manner. We present results on 3D segmentation tasks where our approach outperforms existing state-of-the-art techniques.

# **1. Introduction**

Data obtained with modern 3D sensors such as laser scanners is predominantly in the *irregular* format of point clouds or meshes. Analysis of point clouds has several useful applications such as robot manipulation and autonomous driving. In this work, we aim to develop a new neural network architecture for point cloud processing.

A point cloud consists of a sparse and unordered set of 3D points. These properties of point clouds make it difficult to use traditional convolutional neural network (CNN) architectures for point cloud processing. As a result, existing approaches that directly operate on point clouds are dominated by hand-crafted features. One way to use CNNs for point clouds is by first pre-processing a given point cloud in a form that is amenable to standard spatial convolutions. Following this route, most deep architectures for 3D point cloud analysis require pre-processing of irregular point clouds into either voxel representations (e.g., [43, 35, 42])or 2D images by view projection (e.g., [39, 32, 24, 9]).

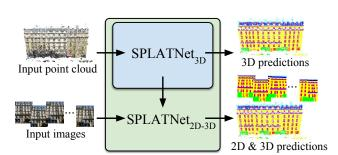


Figure 1: From point clouds and images to semantics. SPLATNet<sub>3D</sub> directly takes point cloud as input and predicts labels for each point. SPLATNet<sub>2D-3D</sub>, on the other hand, jointly processes both point cloud and the corresponding multi-view images for better 2D and 3D predictions.

This is due to the ease of implementing convolution operations on regular 2D or 3D grids. However, transforming point cloud representation to either 2D images or 3D voxels would often result in artifacts and more importantly, a loss in some natural invariances present in point clouds.

Recently, a few network architectures [31, 33, 46] have been developed to directly work on point clouds. One of the main drawbacks of these architectures is that they do not allow a flexible specification of the extent of spatial connectivity across points (filter neighborhood). Both [31] and [33] use max-pooling to aggregate information across points either globally [31] or in a hierarchical manner [33]. This pooling aggregation may lose surface information because the spatial layouts of points are not explicitly considered. It is desirable to capture spatial relationships in point clouds through more general convolution operations while being able to specify filter extents in a flexible manner.

In this work, we propose a generic and flexible neural network architecture for processing point clouds that alleviates some of the aforementioned issues with existing deep architectures. Our key observation is that the bilateral convolution layers (BCLs) proposed in [22] have several favorable properties for point cloud processing. BCL provides a systematic way of filtering unordered points while enabling flexible specifications of the underlying lattice structure on which the convolution operates. BCL smoothly maps input points onto a sparse lattice, performs convolutions on the sparse lattice and then smoothly interpolates the filtered signal back onto the original input points. With BCLs as building blocks, we propose a new neural network architecture, which we refer to as SPLATNet (SParse LATtice Networks), that does hierarchical and spatially-aware feature learning for unordered points. SPLATNet has several advantages for point cloud processing:

- SPLATNet takes the point cloud as input and does not require any pre-processing to voxels or images.
- SPLATNet allows an easy specification of filter neighborhood as in standard CNN architectures.
- With the use of hash table, our network can efficiently deal with sparsity in the input point cloud by convolving only at locations where data is present.
- SPLATNet computes hierarchical and spatially-aware features of an input point cloud with sparse and efficient lattice filters.
- In addition, our network architecture allows an easy mapping of 2D points into 3D space and vice-versa. Following this, we propose a joint 2D-3D deep architecture that processes both the multi-view 2D images and the corresponding 3D point cloud in a single forward pass while being end-to-end learnable.

The inputs and outputs of two versions of the proposed network, SPLATNet<sub>3D</sub> and SPLATNet<sub>2D-3D</sub>, are depicted in Figure 1. We demonstrate the above advantages with experiments on point cloud segmentation. Experiments on both RueMonge2014 facade segmentation [36] and ShapeNet part segmentation [44] demonstrate the superior performance of our technique compared to state-of-the-art techniques, while being computationally efficient.

#### 2. Related Work

Below we briefly review existing deep learning approaches for 3D shape processing and explain differences with our work.

**Multi-view and voxel networks.** Multi-view networks pre-process shapes into a set of 2D rendered images encoding surface depth and normals under various 2D projections [39, 32, 3, 24, 9, 20]. These networks take advantage of high resolution in the input rendered images and transfer learning through fine-tuning of 2D pre-trained image-based architectures. On the other hand, 2D projections can cause surface information loss due to self-occlusions, while view-point selection is often performed through heuristics that are not necessarily optimal for a given task.

Voxel-based methods convert the input 3D shape representation into a 3D volumetric grid. Early voxel-based architectures executed convolution in regular, fixed voxel grids, and were limited to low shape resolutions due to high memory and computation costs [43, 28, 32, 6, 15, 37]. Instead of using fixed grids, more recent approaches preprocess the input shapes into adaptively subdivided, hierarchical grids with denser cells placed near the surface [35, 34, 25, 42, 40]. As a result, they have much lower computational and memory overhead. On the other hand, convolutions are often still executed away from the surface. where most of the shape information resides. An alternative approach is to constrain the execution of volumetric convolutions only along the input sparse set of active voxels of the grid [16]. Our approach generalizes this idea to highdimensional permutohedral lattice convolutions. In contrast to previous work, we do not require pre-processing points into voxels that may cause discretization artifacts and surface information loss. We smoothly map the input surface signal to our sparse lattice, perform convolutions over this lattice, and smoothly interpolate the filter responses back to the input surface. In addition, our architecture can easily incorporate feature representations originating from both 3D point clouds and rendered images within the same lattice, getting the best of both worlds.

**Point cloud networks.** Qi *et al.* [31] pioneered another type of deep networks having the advantage of directly operating on point clouds. The networks learn spatial feature representations for each input point, then the point features are aggregated across the whole point set [31], or hierarchical surface regions [33] through max-pooling. This aggregation may lose surface information since the spatial layout of points is not explicitly considered. In our case, the input points are mapped to a sparse lattice where convolution can be efficiently formulated and spatial relationships in the input data can be effectively captured through flexible filters.

Non-Euclidean networks. An alternative approach is to represent the input surface as a graph (e.g., a polygon mesh or point-based connectivity graph), convert the graph into its spectral representation, then perform convolution in the spectral domain [8, 19, 11, 4]. However, structurally different shapes tend to have largely different spectral bases, and thus lead to poor generalization. Yi et al. [45] proposed aligning shape basis functions through a spectral transformer, which, however, requires a robust initialization scheme. Another class of methods embeds the input shapes into 2D parametric domains and then execute convolutions within these domains [38, 26, 13]. However, these embeddings can suffer from spatial distortions or require topologically consistent input shapes. Other methods parameterize the surface into local patches and execute surface-based convolution within these patches [27, 5, 29]. Such non-Euclidean networks have the advantage of being invariant to surface deformations, yet this invariance might not al-

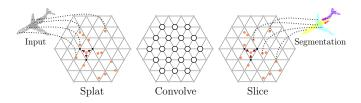


Figure 2: **Bilateral Convolution Layer.** Splat: BCL first interpolates input features F onto a  $d_l$ -dimensional permutohedral lattice defined by the lattice features L at input points. Convolve: BCL then does  $d_l$ -dimensional convolution over this sparsely populated lattice. Slice: The filtered signal is then interpolated back onto the input signal. For illustration, input and output are shown as point cloud and the corresponding segmentation labels.

ways be desirable in man-made object segmentation and classification tasks where large deformations may change the underlying shape or part functionalities and semantics. We refer to Bronstein *et al.* [7] for an excellent review of spectral, patch- and graph-based methods.

**Joint 2D-3D networks.** FusionNet [18] combines shape classification scores from a volumetric and a multi-view network, yet this fusion happens at a late stage, after the final fully connected layer of these networks, and does not jointly consider their intermediate local and global feature representations. In our case, the 2D and 3D feature representations are mapped onto the same lattice, enabling end-to-end learning from both types of input representations.

#### **3. Bilateral Convolution Layer**

In this section, we briefly review the Bilateral Convolution Layer (BCL) that forms the basic building block of our SPLATNet architecture for point clouds. BCL, proposed in [22], provides a way to incorporate sparse highdimensional filtering inside neural networks. In [22], BCL was used as a learnable generalization of bilateral filtering [41, 2], hence the name 'Bilateral Convolution Layer'. Bilateral filtering involves a projection of a given 2D image into a higher-dimensional space (e.g., space defined by position and color) and is traditionally limited to hand-designed filter kernels. BCL provides a way to learn filter kernels in high-dimensional spaces for bilateral filtering. BCL is also shown to be useful for information propagation across video frames [21]. We observe that BCL has several favorable properties to filter data that is inherently sparse and high-dimensional, like point clouds. Here, we briefly describe how a BCL works and then discuss its properties.

#### 3.1. Inputs to BCL

Let  $F \in \mathbb{R}^{n \times d_f}$  be the given *input features* to a BCL, where *n* denotes the number of input points and  $d_f$  denotes the dimensionality of input features at each point. For 3D point clouds, input features can be low-level features such as color, position, *etc.*, and can also be high-level features such as features generated by a neural network.

One of the interesting characteristics of BCL is that it allows a flexible specification of the lattice space in which the convolution operates. This is specified as *lattice features* at each input point. Let  $L \in \mathbb{R}^{n \times d_l}$  denote lattice features at input points with  $d_l$  denoting the dimensionality of the feature space in which convolution operates. For instance, the lattice features can be point position and color (XYZRGB) that define a 6-dimensional filtering space for BCL. For standard 3D spatial filtering of point clouds, L is given as the position (XYZ) of each point. Thus BCL takes input features F and lattice features L of input points and performs  $d_l$ -dimensional filtering of the points.

#### 3.2. Processing steps in BCL

As illustrated in Figure 2, BCL has three processing steps, *splat, convolve* and *slice*, that work as follows.

**Splat.** BCL first projects the input features F onto the  $d_l$ dimensional lattice defined by the lattice features L, via barycentric interpolation. Following [1], BCL uses a permutohedral lattice instead of a standard Euclidean grid for efficiency purposes. The size of lattice simplices or space between the grid points is controlled by scaling the lattice features  $\Lambda L$ , where  $\Lambda$  is a diagonal  $d_l \times d_l$  scaling matrix.

**Convolve.** Once the input points are projected onto the  $d_l$ -dimensional lattice, BCL performs  $d_l$ -dimensional convolution on the splatted signal with learnable filter kernels. Just like in standard spatial CNNs, BCL allows an easy specification of filter neighborhood in the  $d_l$ -dimensional space.

**Slice.** The filtered signal is then mapped back to the input points via barycentric interpolation. The resulting signal can be passed on to other BCLs for further processing. This step is called 'slicing'. BCL allows slicing the filtered signal onto a different set of points other than the input points. This is achieved by specifying a different set of lattice features  $L^{out} \in \mathbb{R}^{m \times d_l}$  at *m* output points of interest.

All the above three processing steps in BCL can be written as matrix multiplications:

$$\hat{F}_c = S_{slice} B_{conv} S_{splat} F_c, \tag{1}$$

where  $F_c$  denotes the  $c^{th}$  column/channel of the input feature F and  $\hat{F}_c$  denotes the corresponding filtered signal.

# 3.3. Properties of BCL

There are several properties of BCL that makes it particularly convenient for point cloud processing. Here, we mention some of those properties:

• The input points to BCL need not be ordered or lie on a grid as they are projected onto a  $d_l$ -dimensional grid defined by lattice features  $L^{in}$ .

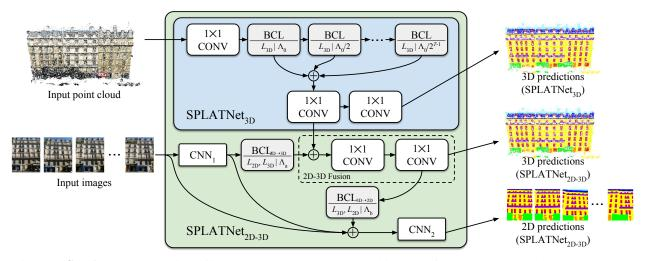


Figure 3: SPLATNet. Illustration of inputs, outputs and network architectures for SPLATNet<sub>3D</sub> and SPLATNet<sub>2D-3D</sub>.

- The input and output points can be different for BCL with the specification of different input and output lattice features  $L^{in}$  and  $L^{out}$ .
- Since BCL allows separate specifications of input and lattice features, input signals can be projected into a different dimensional space for filtering. For instance, a 2D image can be projected into 3D space for filtering.
- Just like in standard spatial convolutions, BCL allows an easy specification of filter neighborhood.
- Since a signal is usually sparse in high-dimension, BCL uses hash tables to index the populated vertices and does convolutions only at those locations. This helps in efficient processing of sparse inputs.

Refer to [1] for more information about sparse highdimensional Gaussian filtering on a permutohedral lattice and refer to [22] for more details on BCL.

## 4. SPLATNet<sub>3D</sub> for Point Cloud Processing

We first introduce SPLATNet<sub>3D</sub>, an instantiation of our proposed network architecture which operates directly on 3D point clouds and is readily applicable to many important 3D tasks. The input to SPLATNet<sub>3D</sub> is a 3D point cloud  $P \in \mathbb{R}^{n \times d}$ , where *n* denotes the number of points and  $d \geq 3$  denotes the number of feature dimensions including point locations *XYZ*. Additional features are often available either directly from 3D sensors or through preprocessing. These can be RGB color, surface normal, curvature, *etc.* at the input points. Note that input features *F* of the first BCL and lattice features *L* in the network each comprises a subset of the *d* feature dimensions:  $d_f \leq d, d_l \leq d$ .

As output, SPLATNet<sub>3D</sub> produces per-point predictions. Tasks like 3D semantic segmentation and 3D object part labeling fit naturally under this framework. With simple techniques such as global pooling [31], SPLATNet<sub>3D</sub> can be modified to produce a single output vector and thus can be extended to other tasks such as classification.

Network architecture. The architecture of SPLATNet<sub>3D</sub> is depicted in Figure 3. The network starts with a single  $1 \times 1$  CONV layer followed by a series of BCLs. The  $1 \times 1$  CONV layer processes each input point separately without any data aggregation. The functionality of BCLs is already explained in Section 3. For SPLATNet<sub>3D</sub>, we use T BCLs each operating on a 3D lattice  $(d_l = 3)$  constructed using 3D point locations XYZ as lattice features,  $L^{in} = L^{out} \in \mathbb{R}^{n \times 3}$ . We note that different BCLs can use different lattice scales  $\Lambda$ . Recall from Section 3 that  $\Lambda$ is a diagonal matrix that controls the spacing between the grid points in the lattice. For BCLs in SPLATNet<sub>3D</sub>, we use the same lattice scales along each of the X, Y and Z directions, *i.e.*,  $\Lambda = \lambda I_3$ , where  $\lambda$  is a scalar and  $I_3$  denotes a  $3 \times 3$  identity matrix. We start with an initial lattice scale  $\lambda_0$  for the first BCL and subsequently divide the lattice scale by a factor of 2 ( $\lambda_t = \lambda_{t-1}/2$ ) for the next T - 1 BCLs. In other words, SPLATNet<sub>3D</sub> with T BCLs use the following lattice scales:  $(\Lambda_0, \Lambda_0/2, \dots, \Lambda_0/2^{T-1})$ . Lower lattice scales imply coarser lattices and larger receptive fields for the filters. Thus, in SPLATNet<sub>3D</sub>, deeper BCLs have longerrange connectivity between input points compared to earlier layers. We will discuss more about the effects of different lattice spaces and their scales later. Like in standard CNNs, SPLATNet allows an easy specification of filter neighborhoods. For all the BCLs, we use filters operating on onering neighborhoods and refer to the supp. material for details on the number of filters per layer.

The responses of the T BCLs are concatenated and then passed through two additional  $1 \times 1$  CONV layers. Finally, a softmax layer produces point-wise class label probabilities. The concatenation operation aggregates information from BCLs operating at different lattice scales. Similar techniques of concatenating outputs from network layers at different depths have been useful in 2D CNNs [17]. All parameterized layers, except for the last CONV layer, are followed by ReLU and BatchNorm. More details about the network architecture are given in the supp. material.

**Lattice spaces and their scales.** The use of BCLs in SPLATNet allows easy specifications of lattice spaces via lattice features and also lattice scales via a scaling matrix.

Changing the lattice scales  $\Lambda$  directly affects the resolution of the signal on which the convolution operates. This gives us direct control over the receptive fields of network layers. Figure 4 shows lattice cell visualizations for different lattice spaces and scales. Using coarser lattice can increase the effective receptive field of a filter. Another way to increase the receptive field of a filter is by increasing its neighborhood size. But, in high-dimensions, this will significantly increase the number of filter parameters. For instance, 3D filters of size 3, 5, 7 on a regular Euclidean grid have  $3^3 = 27, 5^3 = 125, 7^3 = 343$  parameters respectively. On the other hand, making the lattice coarser would not increase the number of filter parameters leading to more computationally efficient network architectures.

We observe that it is beneficial to use finer lattices (larger lattice scales) earlier in the network, and then coarser lattices (smaller lattice scales) going deeper. This is consistent with the common knowledge in 2D CNNs: increasing receptive field gradually through the network can help build hierarchical representations with varying spatial extents and abstraction levels.

Although we mainly experiment with XYZ lattices in this work, BCL allows for other lattice spaces such as position and color space (XYZRGB) or normal space. Using different lattice spaces enforces different connectivity across input points that may be beneficial to the task. In one of the experiments, we experimented with a variant of SPLATNet<sub>3D</sub>, where we add an extra BCL with position and normal lattice features ( $XYZn_xn_yn_z$ ) and observed minor performance improvements.

# $(x, y, z), I_3$

Figure 4: Effect of different lattice spaces and scales. Visualizations for different lattice feature spaces  $L = (x, y, z), (x, y, z), (n_x, n_y, n_z)$  along with lattice scales  $\Lambda = I_3, 8I_3, I_3$ .  $(n_x, n_y, n_z)$  refers to point normals. All points falling in the same lattice cell are colored the same.

### 5. Joint 2D-3D Processing with SPLATNet<sub>2D-3D</sub>

Oftentimes, 3D point clouds are accompanied by 2D images of the same target. For instance, many modern 3D sensors capture RGBD streams and perform 3D reconstruction to obtain 3D point clouds, resulting in both 2D images and point clouds of a scene together with point correspondences between 2D and 3D. One could also easily sample point clouds along with 2D renderings from a given 3D mesh. When such aligned 2D-3D data is present, SPLATNet provides an extremely flexible framework for joint processing. We propose SPLATNet<sub>2D-3D</sub>, another SPLATNet instantiation designed for such joint processing.

The network architecture of the SPLATNet<sub>2D-3D</sub> is depicted in the green box of Figure 3. SPLATNet<sub>2D-3D</sub> encompasses SPLATNet<sub>3D</sub> as one of its components and adds extra computational modules for joint 2D-3D processing. Next, we explain each of these extra components of SPLATNet<sub>2D-3D</sub>, in the order of their computations.

**CNN**<sub>1</sub>. First, we process the given multi-view 2D images using a 2D segmentation CNN, which we refer to as  $\text{CNN}_1$ . In our experiments, we use the DeepLab [10] architecture for  $\text{CNN}_1$  and initialize the network weights with those pre-trained on PASCAL VOC segmentation [12].

**BCL**<sub>2D $\rightarrow$ 3D. CNN<sub>1</sub> outputs features of the image pixels,</sub> whose 3D locations often do not exactly correspond to points in the 3D point cloud. We project information from the pixels onto the point cloud using a BCL with only splat and *slice* operations. As mentioned in Section 3, one of the interesting properties of BCL is that it allows for different input and output points by separate specifications of input and output lattice features,  $L^{in}$  and  $L^{out}$ . Using this property, we use BCL to splat 2D features onto the 3D lattice space and then *slice* the 3D splatted signal on the point cloud. We refer to this BCL, without a convolution operation, as BCL<sub>2D $\rightarrow$ 3D</sub> as illustrated in Figure 5. Specifically, we use 3D locations of the image pixels as input lattice features,  $L^{in} = L_{2D} \in \mathbb{R}^{m \times 3}$ , where m denotes the number of input image pixels. In addition, we use 3D locations of points in the point cloud as output lattice features,  $L^{out} = L_{3D} \in \mathbb{R}^{n \times 3}$ , which are the same lattice features used in SPLATNet<sub>3D</sub>. The lattice scale,  $\Lambda_a$ , controls the smoothness of the projection and can be adjusted according to the sparsity of the point cloud.

**2D-3D Fusion.** At this point, we have the result of  $CNN_1$  projected onto 3D points and also the intermediate features from SPLATNet<sub>3D</sub> that exclusively operates on the input point cloud. Since both of these signals are embedded in the same 3D space, we concatenate these two signals and then use a series of  $1 \times 1$  CONV layers for further processing. The output of the '2D-3D Fusion' module is passed on to a softmax layer to compute class probabilities at each input point of the point cloud.

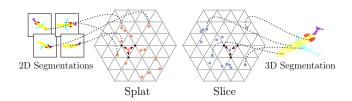


Figure 5: **2D to 3D projection.** Illustration of 2D to 3D projection using *splat* and *slice*usingsplatandsliceoperations. Given input features of 2D images, pixels are projected onto a 3D permutohedral lattice defined by 3D positional lattice features. The splatted signal is then sliced onto the points of interest in a 3D point cloud.

**BCL**<sub>3D→2D</sub>. Sometimes, we are also interested in segmenting 2D images and want to leverage relevant 3D information for better 2D segmentation. For this purpose, we back-project the 3D features computed by the '2D-3D Fusion' module onto the 2D images by a BCL<sub>2D→3D</sub> module. This is the reverse operation of BCL<sub>2D→3D</sub>, where the input and output lattice features are swapped. Similarly, a hyperparameter  $\Lambda_b$  controls the smoothness of the projection.

**CNN**<sub>2</sub>. We then concatenate the output from CNN<sub>1</sub>, input images and the output of BCL<sub>3D $\rightarrow$ 2D</sub>, and pass them through another 2D CNN, CNN<sub>2</sub>, to obtain refined 2D semantic predictions. In our experiments, we find that a simple 2-layered network is good enough for this purpose.

All components in this 2D-3D joint processing framework are differentiable, and can be trained end-to-end. Depending on the availability of 2D or 3D ground-truth labels, loss functions can be defined on either one of the two domains, or on both domains in a multi-task learning setting. More details of the network architecture are provided in the supp. material. We believe that this joint processing capability offered by SPLATNet<sub>2D-3D</sub> can result in better predictions for both 2D images and 3D point clouds. For 2D images, leveraging 3D features helps in view-consistent predictions across multiple viewpoints. For point clouds, incorporating 2D CNNs help leverage powerful 2D deep CNN features computed on high-resolution images.

# 6. Experiments

We evaluate SPLATNet on tasks on two different benchmark datasets of RueMonge2014 [36] and ShapeNet [44]. On RueMonge2014, we conducted experiments on the tasks of 3D point cloud labeling and multi-view image labeling. On ShapeNet, we evaluated SPLATNet on 3D part segmentation. We use Caffe [23] neural network framework for all the experiments. Full code and trained models are publicly available on our project website<sup>1</sup>.

Table 1: **Results on facade segmentation.** Average IoU scores and approximate runtimes for point cloud labeling and 2D image labeling using different techniques. Runtimes indicate the time taken to segment the entire test data (202 images sequentially for 2D and a point cloud for 3D).

Method	Average IoU	Runtime (min)				
With only 3D data						
OctNet [35]	59.2	-				
Autocontext <sub>3D</sub> [14]	54.4	16				
SPLATNet <sub>3D</sub> (Ours)	65.4	0.06				
With both 2D and 3D data						
Autocontext <sub>2D-3D</sub> [14]	62.9	87				
SPLATNet <sub>2D-3D</sub> (Ours)	69.8	1.20				
(a) Point	cloud labeling					
Method	Average IoU	Runtime (min)				
Autocontext <sub>2D</sub> [14]	60.5	117				
Autocontext <sub>2D-3D</sub> [14]	62.7	146				
DeepLab <sub>2D</sub> [10]	69.3	0.84				
SPLATNet <sub>2D-3D</sub> (Ours)	70.6	4.34				

(b) Multi-view image labeling

#### 6.1. RueMonge2014 facade segmentation

Here, the task is to assign semantic label to every point in a point cloud and/or corresponding multi-view 2D images.

**Dataset.** RueMonge2014 [36] provides a standard benchmark for 2D and 3D facade segmentation and also inverse procedural modeling. The dataset consists of 428 high-resolution and multi-view images obtained from a street in Paris. A point cloud with approximately 1M points is reconstructed using the multi-view images. A ground-truth labeling with seven semantic classes of door, shop, balcony, window, wall, sky and roof are provided for both 2D images and the point cloud. Sample point cloud sections and 2D images with their corresponding ground truths are shown in Figure 6 and 7 respectively. For evaluation, Intersection over Union (IoU) score is computed for each of the seven classes and then averaged to get a single overall IoU.

**Point cloud labeling.** We use our SPLATNet<sub>3D</sub> architecture for the task of point cloud labeling on this dataset. We use 5 BCLs followed by a couple of  $1 \times 1$  CONV layers. Input features to the network comprise of a 7-dimensional vector at each point representing RGB color, normal and height above the ground. For all the BCLs, we use XYZlattice space  $(L_{3D})$  with  $\Lambda_0 = 64I_3$ . Experimental results with average IoU and runtime are shown in Table 1a. Results show that, with only 3D data, our method achieves an IoU of 65.4 which is a considerable improvement (6.2 IoU  $\uparrow$ ) over the state-of-the-art deep network, OctNet [35].

Since this dataset comes with multi-view 2D images, one

http://vis-www.cs.umass.edu/splatnet

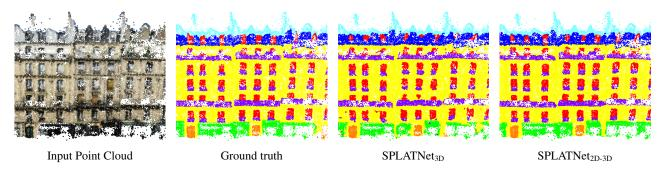


Figure 6: Facade point cloud labeling. Sample visual results of SPLATNet<sub>3D</sub> and SPLATNet<sub>2D-3D</sub>.

could leverage the information present in 2D data for better point cloud labeling. We use SPLATNet<sub>2D-3D</sub> to leverage 2D information and obtain better 3D segmentations. Table 1a shows the experimental results when using both the 2D and 3D data as input. SPLATNet<sub>2D-3D</sub> obtains an average IoU of 69.8 outperforming the previous state-of-the-art by a large margin (6.9 IoU  $\uparrow$ ), thereby setting up a new stateof-the-art on this dataset. This is also a significant improvement from the IoU obtained with SPLATNet<sub>3D</sub> demonstrating the benefit of leveraging 2D and 3D information in a joint framework. Runtimes in Table 1a also indicate that our SPLATNet approach is much faster compared to traditional Autocontext techniques. Sample visual results for 3D facade labeling are shown in Figure 6.

**Multi-view image labeling.** As illustrated in Section 5, we extend 2D CNNs with SPLATNet<sub>2D-3D</sub> to obtain better multi-view image segmentation. Table 1b shows the results of multi-view image labeling on this dataset using different techniques. Using DeepLab (CNN<sub>1</sub>) already outperforms existing state-of-the-art by a large margin. Leveraging 3D information via SPLATNet<sub>2D-3D</sub> boosts the performance to 70.6 IoU. An increase of 1.3 IoU from only using CNN<sub>1</sub> demonstrates the potential of our joint 2D-3D framework in leveraging 3D information for better 2D segmentation.

#### 6.2. ShapeNet part segmentation

The task of part segmentation is to assign a part category label to each point in a point cloud representing a 3D object.

**Dataset.** The ShapeNet Part dataset [44] is a subset of ShapeNet, which contains 16681 objects from 16 categories, each with 2-6 part labels. The objects are consistently aligned and scaled to fit into a unit cube, and the ground-truth annotations are provided on sampled points on the shape surfaces. It is common to assume that the category of the input 3D object is known, narrowing the possible part labels to the ones specific to the given object category. We report standard IoU scores for evaluation of part segmentation. An IoU score is computed for each object and then averaged within the objects in a category to compute mean




Figure 7: **2D facade segmentation.** Sample visual results of SPLATNet<sub>2D-3D</sub>.

IoU (mIoU) for each object category. In addition to reporting mIoU score for each object category, we also report 'class average mIoU' which is the average mIoU across all object categories, and also 'instance average mIoU', which is the average mIoU across all objects.

**3D part segmentation.** We evaluate both SPLATNet<sub>3D</sub> and SPLATNet<sub>2D-3D</sub> for this task. First, we discuss the architecture and results with SPLATNet<sub>3D</sub> that uses only 3D point clouds as input. Since the category of the input object is assumed to be known, we train separate networks for each object category. SPLATNet<sub>3D</sub> network architecture for this taks is also composed of 5 BCLs. Point locations XYZ are used as input features as well as lattice features L for all the BCLs and the lattice scale for the first BCL layer is  $\Lambda_0 = 64I_3$ . Experimental results are shown in Table 2. SPLATNet<sub>3D</sub> obtains a class average mIoU of 82.0 and an instance average mIoU of 84.6, which is on-par with the best networks that only take point clouds as input (Point-

Table 2: **Results on ShapeNet part segmentation.** Class average mIoU, instance average mIoU and mIoU scores for all the categories on the task of point cloud labeling using different techniques.

#instances			2690	76	55	898	3758	69	787	392	1547	451	202	184	283	66	152	5271
	class	instance	air-	bag	cap	car	chair	ear-	guitar	knife	lamp	laptop	motor-	mug	pistol	rocket	skate-	table
	avg.	avg.	plane					phone					bike				board	
Yi et al. [44]	79.0	81.4	81.0	78.4	77.7	75.7	87.6	61.9	92.0	85.4	82.5	95.7	70.6	91.9	85.9	53.1	69.8	75.3
3DCNN [31]	74.9	79.4	75.1	72.8	73.3	70.0	87.2	63.5	88.4	79.6	74.4	93.9	58.7	91.8	76.4	51.2	65.3	77.1
Kd-network [25]	77.4	82.3	80.1	74.6	74.3	70.3	88.6	73.5	90.2	87.2	81.0	94.9	57.4	86.7	78.1	51.8	69.9	80.3
PointNet [31]	80.4	83.7	83.4	78.7	82.5	74.9	89.6	73.0	91.5	85.9	80.8	95.3	65.2	93.0	81.2	57.9	72.8	80.6
PointNet++ [33]	81.9	85.1	82.4	79.0	87.7	77.3	90.8	71.8	91.0	85.9	83.7	95.3	71.6	94.1	81.3	58.7	76.4	82.6
SyncSpecCNN [45]	82.0	84.7	81.6	81.7	81.9	75.2	90.2	74.9	93.0	86.1	84.7	95.6	66.7	92.7	81.6	60.6	82.9	82.1
SPLATNet <sub>3D</sub>	82.0	84.6	81.9	83.9	88.6	79.5	90.1	73.5	91.3	84.7	84.5	96.3	69.7	95.0	81.7	59.2	70.4	81.3
SPLATNet <sub>2D-3D</sub>	83.7	85.4	83.2	84.3	89.1	80.3	90.7	75.5	92.1	87.1	83.9	96.3	75.6	95.8	83.8	64.0	75.5	81.8




Figure 8: **ShapeNet part segmentation.** Sample visual results of SPLATNet<sub>3D</sub> and SPLATNet<sub>2D-3D</sub>.

Net++ [33] uses surface normals as additional inputs).

We also adopt our SPLATNet<sub>2D-3D</sub> network, which operates on both 2D and 3D data, for this task. For the joint framework to work, we need rendered 2D views and corresponding 3D locations for each pixel in the renderings. We first render 3-channel images: Phong shading [30], depth, and height from ground. Cameras are placed on the 20 vertices of a dodecahedron from a fixed distance, pointing towards the object's center. The 2D-3D correspondences can be generated by carrying the XYZ coordinates of 3D points into the rendering rasterization pipeline so that each pixel also acquires coordinate values from the surface point projected onto it. Results in Table 2 show that incorporating 2D information allows SPLATNet<sub>2D-3D</sub> to improve noticeably from SPLATNet<sub>3D</sub> with 1.7 and 0.8 increase in class and instance average mIoU respectively. SPLATNet<sub>2D-3D</sub> obtains a class average IoU of 83.7 and an instance average IoU of 85.4, outperforming existing state-of-the-art approaches.

On one Nvidia GeForce GTX 1080 Ti, SPLATNet<sub>3D</sub> runs at 9.4 shapes/sec, while SPLATNet<sub>2D-3D</sub> is slower at 0.4 shapes/sec due to a relatively large 2D network operat-

ing on 20 high-resolution  $(512 \times 512)$  views, which takes up more than 95% of the computation time. In comparison, PointNet++ runs at 2.7 shapes/sec on the same hardware<sup>2</sup>.

**Six-dimensional filtering.** We experiment with a variant of SPLATNet<sub>3D</sub> where an additional BCL with 6-dimensional position and normal lattice features  $(XYZn_xn_yn_z)$  is added between the last two  $1 \times 1$  CONV layers. This modification gave only a marginal improvement of 0.2 IoU over standard SPLATNet<sub>3D</sub> in terms of both class and instance average mIoU scores.

#### 7. Conclusion

In this work, we propose the SPLATNet architecture for point cloud processing. SPLATNet directly takes point clouds as input and computes hierarchical and spatiallyaware features with sparse and efficient lattice filters. In addition, SPLATNet allows an easy mapping of 2D information into 3D and vice-versa, resulting in a novel network architecture for joint processing of point clouds and multi-view images. Experiments on two different benchmark datasets show that the proposed networks compare favorably against state-of-the-art approaches for segmentation tasks. In the future, we would like to explore the use of additional input features (*e.g.*, texture) and also the use of other high-dimensional lattice spaces in our networks.

Acknowledgements Maji acknowledges support from NSF (Grant No. 1617917). Kalogerakis acknowledges support from NSF (Grant No. 1422441 and 1617333). Yang acknowledges support from NSF (Grant No. 1149783). We acknowledge the MassTech Collaborative grant for funding the UMass GPU cluster.

<sup>&</sup>lt;sup>2</sup>We use the public implementation released by the authors (https: //github.com/charlesq34/pointnet2) with settings: model = 'pointnet2\_part\_seg\_msg\_one\_hot', VOTE\_NUM = 12, num\_point = 3000 (in consistence with our experiments).

# References

- A. Adams, J. Baek, and M. A. Davis. Fast high-dimensional filtering using the permutohedral lattice. *Computer Graphics Forum*, 29(2):753–762, 2010. 3, 4
- [2] V. Aurich and J. Weule. Non-linear Gaussian filters performing edge preserving diffusion. In *DAGM*, pages 538–545. Springer, 1995. 3
- [3] S. Bai, X. Bai, Z. Zhou, Z. Zhang, and L. J. Latecki. GIFT: a real-time and scalable 3D shape search engine. In *Proc. CVPR*, 2016. 2
- [4] D. Boscaini, J. Masci, S. Melzi, M. M. Bronstein, U. Castellani, and P. Vandergheynst. Learning class-specific descriptors for deformable shapes using localized spectral convolutional networks. In *Proc. SGP*, 2015. 2
- [5] D. Boscaini, J. Masci, E. Rodolà, and M. M. Bronstein. Learning shape correspondence with anisotropic convolutional neural networks. In *Proc. NIPS*, 2016. 2
- [6] A. Brock, T. Lim, J. M. Ritchie, and N. Weston. Generative and discriminative voxel modeling with convolutional neural networks. arXiv:1608.04236, 2016. 2
- [7] M. M. Bronstein, J. Bruna, Y. LeCun, A. Szlam, and P. Vandergheynst. Geometric deep learning: Going beyond euclidean data. *IEEE Signal Processing Magazine*, 34(4):18– 42, 2017. 3
- [8] J. Bruna, W. Zaremba, A. Szlam, and Y. LeCun. Spectral networks and locally connected networks on graphs. In *Proc. ICLR*, 2014. 2
- [9] Z. Cao, Q. Huang, and K. Ramani. 3D object classification via spherical projections. In *Proc. 3DV*, 2017. 1, 2
- [10] L.-C. Chen, G. Papandreou, I. Kokkinos, K. Murphy, and A. L. Yuille. Semantic image segmentation with deep convolutional nets and fully connected CRFs. In *Proc. ICLR*, 2015. 5, 6
- [11] M. Defferrard, X. Bresson, and P. Vandergheynst. Convolutional neural networks on graphs with fast localized spectral filtering. arXiv:1606.09375, 2016. 2
- [12] M. Everingham, S. M. A. Eslami, L. Van Gool, C. K. I. Williams, J. Winn, and A. Zisserman. The Pascal Visual Object Classes Challenge: A retrospective. *IJCV*, 111(1):98– 136, Jan. 2015. 5
- [13] D. Ezuz, J. Solomon, V. G. Kim, and M. Ben-Chen. GWCNN: A metric alignment layer for deep shape analysis. *Computer Graphics Forum*, 36(5), 2017. 2
- [14] R. Gadde, V. Jampani, R. Marlet, and P. Gehler. Efficient 2D and 3D facade segmentation using auto-context. *PAMI*, 2017. 6
- [15] A. Garcia-Garcia, F. Gomez-Donoso, J. G. Rodríguez, S. Orts, M. Cazorla, and J. A. López. PointNet: A 3D convolutional neural network for real-time object class recognition. In *Proc. IJCNN*, 2016. 2
- [16] B. Graham and L. van der Maaten. Submanifold sparse convolutional networks. arXiv:1706.01307, 2017. 2
- [17] B. Hariharan, P. Arbeláez, R. Girshick, and J. Malik. Hypercolumns for object segmentation and fine-grained localization. In *Proc. CVPR*, pages 447–456, 2015. 5

- [18] V. Hegde and R. Zadeh. FusionNet: 3D object classification using multiple data representations. arXiv:1607.05695, 2016. 3
- [19] M. Henaff, J. Bruna, and Y. LeCun. Deep convolutional networks on graph-structured data. arXiv:1506.05163, 2015. 2
- [20] H. Huang, E. Kalegorakis, S. Chaudhuri, D. Ceylan, V. Kim, and E. Yumer. Learning local shape descriptors with viewbased convolutional neural networks. *ACM Trans. Graph.*, 2018. 2
- [21] V. Jampani, R. Gadde, and P. V. Gehler. Video propagation networks. In *Proc. CVPR*, 2017. 3
- [22] V. Jampani, M. Kiefel, and P. V. Gehler. Learning sparse high dimensional filters: Image filtering, dense CRFs and bilateral neural networks. In *Proc. CVPR*, 2016. 1, 3, 4
- [23] Y. Jia, E. Shelhamer, J. Donahue, S. Karayev, J. Long, R. Girshick, S. Guadarrama, and T. Darrell. Caffe: Convolutional architecture for fast feature embedding. In *Proc. ACM Multimedia*, 2014. 6
- [24] E. Kalogerakis, M. Averkiou, S. Maji, and S. Chaudhuri. 3D shape segmentation with projective convolutional networks. In *Proc. CVPR*, 2017. 1, 2
- [25] R. Klokov and V. Lempitsky. Escape from cells: Deep Kd-Networks for the recognition of 3D point cloud models. In *Proc. ICCV*, 2017. 2, 8
- [26] H. Maron, M. Galun, N. Aigerman, M. Trope, N. Dym, E. Yumer, V. G. Kim, and Y. Lipman. Convolutional neural networks on surfaces via seamless toric covers. *ACM Trans. Graph.*, 36(4), 2017. 2
- [27] J. Masci, D. Boscaini, M. Bronstein, and P. Vandergheynst. Geodesic convolutional neural networks on Riemannian manifolds. In *Proc. ICCV workshops*, 2015. 2
- [28] D. Maturana and S. Scherer. 3D convolutional neural networks for landing zone detection from LiDAR. In *Proc. ICRA*, 2015. 2
- [29] F. Monti, D. Boscaini, J. Masci, E. Rodola, J. Svoboda, and M. M. Bronstein. Geometric deep learning on graphs and manifolds using mixture model CNNs. In *Proc. CVPR*, 2017.
- [30] B. T. Phong. Illumination for computer generated pictures. *Commun. ACM*, 18(6), 1975. 8
- [31] C. R. Qi, H. Su, K. Mo, and L. J. Guibas. PointNet: Deep learning on point sets for 3D classification and segmentation. In *Proc. CVPR*, 2017. 1, 2, 4, 8
- [32] C. R. Qi, H. Su, M. Niener, A. Dai, M. Yan, and L. J. Guibas. Volumetric and multi-view CNNs for object classification on 3D data. In *Proc. CVPR*, 2016. 1, 2
- [33] C. R. Qi, L. Yi, H. Su, and L. Guibas. PointNet++: Deep hierarchical feature learning on point sets in a metric space. In *Proc. NIPS*, 2017. 1, 2, 8
- [34] G. Riegler, A. O. Ulusoy, H. Bischof, and A. Geiger. Oct-NetFusion: Learning depth fusion from data. In *Proc. 3DV*, 2017. 2
- [35] G. Riegler, A. O. Ulusoys, and A. Geiger. Octnet: Learning deep 3D representations at high resolutions. In *Proc. CVPR*, 2017. 1, 2, 6
- [36] H. Riemenschneider, A. Bódis-Szomorú, J. Weissenberg, and L. Van Gool. Learning where to classify in multi-view semantic segmentation. In *Proc. ECCV*, 2014. 2, 6

- [37] N. Sedaghat, M. Zolfaghari, E. Amiri, and T. Brox. Orientation-boosted voxel nets for 3D object recognition. In *Proc. BMVC*, 2017. 2
- [38] A. Sinha, J. Bai, and K. Ramani. Deep learning 3D shape surfaces using geometry images. In *Proc. ECCV*, 2016. 2
- [39] H. Su, S. Maji, E. Kalogerakis, and E. G. Learned-Miller. Multi-view convolutional neural networks for 3D shape recognition. In *Proc. ICCV*, 2015. 1, 2
- [40] M. Tatarchenko, A. Dosovitskiy, and T. Brox. Octree generating networks: Efficient convolutional architectures for high-resolution 3D outputs. In *Proc. ICCV*, 2017. 2
- [41] C. Tomasi and R. Manduchi. Bilateral filtering for gray and color images. In *Proc. ICCV*, 1998. 3
- [42] P.-S. Wang, Y. Liu, Y.-X. Guo, C.-Y. Sun, and X. Tong. O-CNN: Octree-based convolutional neural networks for 3D shape analysis. ACM Trans. Graph., 36(4), 2017. 1, 2
- [43] Z. Wu, S. Song, A. Khosla, F. Yu, L. Zhang, X. Tang, and J. Xiao. 3D shapenets: A deep representation for volumetric shapes. In *Proc. CVPR*, 2015. 1, 2
- [44] L. Yi, V. G. Kim, D. Ceylan, I. Shen, M. Yan, H. Su, A. Lu, Q. Huang, A. Sheffer, L. Guibas, et al. A scalable active framework for region annotation in 3D shape collections. *ACM Trans. Graph.*, 35(6):210, 2016. 2, 6, 7, 8
- [45] L. Yi, H. Su, X. Guo, and L. Guibas. SyncSpecCNN: Synchronized spectral CNN for 3D shape segmentation. In *Proc. CVPR*, 2017. 2, 8
- [46] M. Zaheer, S. Kottur, S. Ravanbakhsh, B. Poczos, R. R. Salakhutdinov, and A. J. Smola. Deep sets. In *Proc. NIPS*, pages 3394–3404, 2017. 1